CALGARY REAL ESTATE LEASING CONFERENCE 2013

NEW DEVELOPMENT GUIDELINES ON THE HORIZON : WHAT ROLE CAN THE INDUSTRY HAVE IN SHAPING NEW POLICY?



DAVID A. DOWN, AAA, FRAIC, LEED AP SENIOR ARCHITECT; COORDINATOR, URBAN DESIGN & HERITAGE CITY OF CALGARY



CALGARY MUNICIPAL DEVELOPMENT PLAN 7 Goals:

- Prosperous economy
- Compact city
- Great communities
- Good urban design
- Connecting the city
- Greening the city
- Managing growth and change





POLICY FRAMEWORK

Municipal Development Plan (2009) Calgary Transportation Plan (2009) Centre City Plan (2007)

Municipal Development Plan urban design objectives:

Section 2.4 "Urban Design" Section 2.4.1 "Creating a Beautiful City" Section 2.4.1(d) "Urban Design Excellence" Section 2.4.3 "Enhancing the Public Rea Section 3.3 "Typologies"

Calgary Transportation Planaligned transportation strategies:Section 3.7"Complete Streets"







URBAN DESIGN FRAMEWORK



MAKE CALGARY A MORE BEAUTIFUL, MEMORABLE CITY WITH A COMMITMENT TO EXCELLENCE IN URBAN DESIGN

Calgary Municipal Development Plan, Objective 2.4.1



URBAN DESIGN FRAMEWORK

• The Urban Design Framework is the guiding document for city business unit collaboration on projects and policy work involving urban design and the public realm.

• The Urban Design Team in LUPP is the specialist group responsible for guiding the City of Calgary urban design direction; creating urban design guidelines, providing detailed architectural and urban design review, as requested; and generally coordinating the conceptual design of improvements to the public realm.

• The Urban Design Team is circulated as a CPAG specialist, and required to work within CPAG application process timelines.










DOWNTOWN UNDERPASS URBAN DESIGN GUIDELINES










calgary.ca/centrecity

call 3-1-1



CENTRE CITY ILLUMINATION GUIDELINE







calgary.ca/landuse | call 3-1-1







BIRD-FRIENDLY URBAN DESIGN GUIDELINE

BIRD-FRIENDLY URBAN DESIGN GUIDELINES 🖊


Integrating Natural Systems with Human Activities

DRAFT REPORT SEPTEMBER 2010



calgary.ca/landuse | call 3-1-1





ms of personal

CENTRE CITY URBAN DESIGN GUIDELINE

"Make Calgary a more beautiful, memorable city with a commitment to excellence in Urban Design."

Calgary Centre City Urban Design Guidelines

2 2 3 1



CIVITAS Urban Design in collaboration with AECOM and Beasley + Associates for the City of Calgary

April 30 2013







CENTRE CITY URBAN DESIGN GUIDELINE

Bylaws and Policies by Land Use Planning & Policy

Municipal Development Plan (MDP) Land Use Bylaw 1P2007 Downtown Land Use District Various Direct Control Bylaws Centre City Plan Beltline Area Redevelopment Plan (ARP) East Village Area Redevelopment Plan (ARP) Eau Claire Area Redevelopment Plan (ARP) Chinatown Area Redevelopment Plan (ARP) Downtown West Area Redevelopment Plan (ARP) +15 Policv **Centre City Illumination Guidelines** Bird Friendly Urban Design Guidelines Downtown Underpass Urban Design Guidelines Calgary Downtown Retail District Strategy Approved 17 Avenue SW Urban Design Strategy Midtown: An Urban Design Strategy for Midtown Calgary

Transportation Policies

Calgary Transportation Plan Complete Streets Guide Centre City Mobility Plan Pedestrian Policy Cycling Strategy Bicycle Policy Bicycle Parking Handbook – A Developer's Guide Calgary Pathway & Bikeway Plan Report Traffic Calming Policy

Parks Policies

Centre City Parks: Open Space Management Plan Centre City Parks and Public Realm Enhancements Plan Sustainable Development Guidelines for Trees, Shrubs, and Groundcovers Calgary... A City of Trees: Parks Urban Forest Strategic Plan

Calgary Transit Policies

Transit Friendly Design Guide Public Art Policy Corporate Public Art Policy

Universal Design

Universal Design Handbook: Building Accessible and Inclusive Environments Access Design Standards

Water Resources Policies

Stormwater Management and Design Manual Watershed Management Plans City-wide Stormwater Targets LID Technical Guidance Manual



LARGE COMMERCIAL URBAN DESIGN GUIDELINE





BEST PRACTICE: LARGE FORMAT SITE PLANNING



EDGEWOOD RETAIL DISTRICT, ATLANTA









ENGAGEMENT STRATEGIES: PUBLIC WORKSHOPS





DEVELOPER CHALLENGE WORKSHOPS



DEERFOOT MALL RE-IMAGINING SHAPE PROPERTIES




"CONSUMER PREFERENCE" SESSIONS







IDEATION: URBAN DESIGN PRINCIPLE DISCUSSION



HIGHSTREET STREET ORIENTED, MULTI-STOREY RETAIL



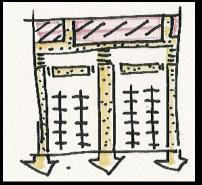
AMENITY SPACE CENTRAL, FOCUSED OUTDOOR ACTIVITY SPACE




INTERFACE ZONE STRATEGIC LOCATION OF ACTIVE USES



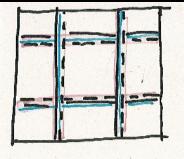
IDEATION: URBAN DESIGN PRINCIPLE DISCUSSION



BIG BOX PARKING STRUCTURED, STRATEGICALLY LOCATED



COMPACT PARKING LOTS BROKEN INTO SMALLER WALKABLE MODULES



UTILITY GRID DESIGNED TO FACILITATE BLOCK STRUCTURE




OUTCOMES

COORDINATION

CONSISTENCY

• CLARITY

• CERTAINTY



84TH STREET REALIGNMENT



CALGARY REAL ESTATE LEASING CONFERENCE 2013

NEW DEVELOPMENT GUIDELINES ON THE HORIZON : WHAT ROLE CAN THE INDUSTRY HAVE IN SHAPING NEW POLICY?



DAVID A. DOWN, AAA, FRAIC, LEED AP SENIOR ARCHITECT; COORDINATOR, URBAN DESIGN & HERITAGE CITY OF CALGARY david.down@calgary.ca

